10a Ascot 9t



CANLEY HEIGHTS.

A division of the Department of Finance & Services

LAND AND PROPERTY INFORMATION NEW SOUTH WALES - TITLE SEARCH

FOLIO: 12/207584

\_\_\_\_

VOL 9365 FOL 89 IS THE CURRENT CERTIFICATE OF TITLE

LAND

LOT 12 IN DEPOSITED PLAN 207584
AT CANLEY HEIGHTS
LOCAL GOVERNMENT AREA FAIRFIELD
PARISH OF ST LUKE COUNTY OF CUMBERLAND

FIRST SCHEDULE

THE COUNCIL OF THE MUNICIPALITY OF FAIRFIELD

SECOND SCHEDULE (0 NOTIFICATIONS)

TITLE DIAGRAM DP207584

-----

NIL

NOTATIONS

UNREGISTERED DEALINGS: NIL

\*\*\* END OF SEARCH \*\*\*

lg:fair-lrao Greg Foster

PRINTED ON 21/5/2012



LAND AND PROPERTY INFORMATION NEW SOUTH WALES - TITLE SEARCH

FOLIO: 2/202875

----

 SEARCH DATE
 TIME
 EDITION NO
 DATE

 26/7/2012
 2:06 PM

VOL 9047 FOL 189 IS THE CURRENT CERTIFICATE OF TITLE

LAND

\_\_\_\_

LOT 2 IN DEPOSITED PLAN 202875

LOCAL GOVERNMENT AREA FAIRFIELD

PARISH OF ST LUKE COUNTY OF CUMBERLAND

TITLE DIAGRAM DP202875

FIRST SCHEDULE

THE COUNCIL OF THE MUNICIPALITY OF FAIRFIELD

SECOND SCHEDULE (2 NOTIFICATIONS)

1 RESERVATIONS AND CONDITIONS IN THE CROWN GRANT(S)

2 N491188 EASEMENT FOR UNDERGROUND CABLES, AFFECTING PART OF THE LAND WITHIN DESCRIBED SHOWN AS EASEMENT FOR UNDERGROUND CABLES IN DP548286

NOTATIONS

UNREGISTERED DEALINGS: NIL

\*\*\* END OF SEARCH \*\*\*

lg:fair-lrao Greg Foster

PRINTED ON 26/7/2012



LAND AND PROPERTY INFORMATION NEW SOUTH WALES - TITLE SEARCH

FOLIO: 2/216678

-----

VOL 9508 FOL 76 IS THE CURRENT CERTIFICATE OF TITLE

LAND

\_\_\_\_

LOT 2 IN DEPOSITED PLAN 216678
AT FAIRFIELD
LOCAL GOVERNMENT AREA FAIRFIELD
PARISH OF ST LUKE COUNTY OF CUMBERLAND
TITLE DIAGRAM DP216678

FIRST SCHEDULE

THE COUNCIL OF THE MUNICIPALITY OF FAIRFIELD

SECOND SCHEDULE (2 NOTIFICATIONS)

1 RESERVATIONS AND CONDITIONS IN THE CROWN GRANT(S)

2 LAND EXCLUDES MINERALS (S.536AA LOCAL GOVERNMENT ACT, 1919)

NOTATIONS

UNREGISTERED DEALINGS: NIL

\*\*\* END OF SEARCH \*\*\*

lg:fair-lrao Greg Foster

PRINTED ON 9/10/2012



LAND AND PROPERTY INFORMATION NEW SOUTH WALES - TITLE SEARCH

FOLIO: 2/548510

SEARCH DATE -----

TIME

EDITION NO \_\_\_\_\_

21/5/2012

4:10 PM

\_\_\_\_

VOL 11589 FOL 226 IS THE CURRENT CERTIFICATE OF TITLE

LAND

LOT 2 IN DEPOSITED PLAN 548510 LOCAL GOVERNMENT AREA FAIRFIELD PARISH OF ST LUKE COUNTY OF CUMBERLAND TITLE DIAGRAM DP548510

FIRST SCHEDULE \_\_\_\_\_

THE COUNCIL OF THE MUNICIPALITY OF FAIRFIELD

SECOND SCHEDULE (2 NOTIFICATIONS)

1 RESERVATIONS AND CONDITIONS IN THE CROWN GRANT(S)

F417733 EASEMENT FOR SUPPORT APPURTENANT TO THE LAND ABOVE DESCRIBED AFFECTING THE LAND SHOWN AS EASEMENT VIDE F417733 IN DP548510

NOTATIONS

UNREGISTERED DEALINGS: NIL

\*\*\* END OF SEARCH \*\*\*

Check Lot 2 DP 202875

lg:fair-lrao Greg Foster

PRINTED ON 21/5/2012.



25 AiB BARBARA ST PAIRFIELD.

LAND AND PROPERTY INFORMATION NEW SOUTH WALES - TITLE SEARCH

FOLIO: 2/20333

SEARCH DATE TIME \_\_\_\_\_ EDITION NO DATE 21/5/2012 4:00 PM

VOL 5724 FOL 163 IS THE CURRENT CERTIFICATE OF TITLE

LAND

LOT 2 IN DEPOSITED PLAN 20333 LOCAL GOVERNMENT AREA FAIRFIELD PARISH OF ST LUKE COUNTY OF CUMBERLAND TITLE DIAGRAM DP20333

FIRST SCHEDULE

THE COUNCIL OF THE MUNICIPALITY OF FAIRFIELD

(T G211711)

SECOND SCHEDULE (1 NOTIFICATION)

1 RESERVATIONS AND CONDITIONS IN THE CROWN GRANT(S)

NOTATIONS

UNREGISTERED DEALINGS: NIL

\*\*\* END OF SEARCH \*\*\*

lg:fair-lrao Greg Foster

PRINTED ON 21/5/2012



25A & B BARBARA STREET. PAIRFIELD

LAND AND PROPERTY INFORMATION NEW SOUTH WALES - TITLE SEARCH

FOLIO: 3/20333

-----

SEARCH DATE

TIME

EDITION NO

DATE

21/5/2012

4:01 PM

-----

\_\_\_\_

VOL 5825 FOL 121 IS THE CURRENT CERTIFICATE OF TITLE

LAND

LOT 3 IN DEPOSITED PLAN 20333

LOCAL GOVERNMENT AREA FAIRFIELD

PARISH OF ST LUKE COUNTY OF CUMBERLAND

TITLE DIAGRAM DP20333

FIRST SCHEDULE

THE COUNCIL OF THE MUNICIPALITY OF FAIRFIELD

(T F470968)

SECOND SCHEDULE (1 NOTIFICATION)

1 RESERVATIONS AND CONDITIONS IN THE CROWN GRANT(S)

NOTATIONS

UNREGISTERED DEALINGS: NIL

\*\*\* END OF SEARCH \*\*\*

lg:fair-lrao Greg Foster

PRINTED ON 21/5/2012



LAND AND PROPERTY INFORMATION NEW SOUTH WALES - TITLE SEARCH

FOLIO: 1/216678

SEARCH DATE EDITION NO DATE TIME 9/10/2012 8:23 AM 1 9/9/1996

LAND

LOT 1 IN DEPOSITED PLAN 216678 AT FAIRFIELD LOCAL GOVERNMENT AREA FAIRFIELD PARISH OF ST LUKE COUNTY OF CUMBERLAND TITLE DIAGRAM DP216678

FIRST SCHEDULE

THE COUNCIL OF THE CITY OF FAIRFIELD

(PA64894)

SECOND SCHEDULE (1 NOTIFICATION)

1 V570387 LAND EXCLUDES MINERALS

NOTATIONS

NOTE: THE CERTIFICATE OF TITLE FOR THIS FOLIO OF THE REGISTER DOES NOT INCLUDE SECURITY FEATURES INCLUDED ON COMPUTERISED CERTIFICATES OF TITLE ISSUED FROM 4TH JANUARY, 2004. IT IS RECOMMENDED THAT STRINGENT PROCESSES ARE ADOPTED IN VERIFYING THE IDENTITY OF THE PERSON(S) CLAIMING A RIGHT TO DEAL WITH THE LAND COMPRISED IN THIS FOLIO.

UNREGISTERED DEALINGS: NIL

\*\*\* END OF SEARCH \*\*\*

lg:fair-lrao Greg Foster

PRINTED ON 9/10/2012



64,64A à 64B BAREENA ST CAMLEY VAUX

LAND AND PROPERTY INFORMATION NEW SOUTH WALES - TITLE SEARCH

FOLIO: 3/564576

SEARCH DATE -----

TIME ----

EDITION NO DATE

21/5/2012

3:56 PM

VOL 12273 FOL 141 IS THE CURRENT CERTIFICATE OF TITLE

LAND

LOT 3/IN DEPOSITED PLAN 564576

AT CABRAMATTA

LOCAL GOVERNMENT AREA FAIRFIELD

PARISH OF ST LUKE COUNTY OF CUMBERLAND

TITLE DIAGRAM DP564576

FIRST SCHEDULE

THE COUNCIL OF THE MUNICIPALITY OF FAIRFIELD

SECOND SCHEDULE (2 NOTIFICATIONS)

1 RESERVATIONS AND CONDITIONS IN THE CROWN GRANT(S)

DP564576 RIGHT OF WAY AFFECTING THE PART(S) SHOWN SO BURDENED IN THE TITLE DIAGRAM

NOTATIONS

UNREGISTERED DEALINGS: NIL

\*\*\* END OF SEARCH \*\*\*

lg:fair-lrao Greg Foster

PRINTED ON 21/5/2012



Order number: 27723478 Your Reference: VH100.25861 27/03/15 11:50

### LAND AND PROPERTY INFORMATION NEW SOUTH WALES - TITLE SEARCH

\_\_\_\_\_\_

FOLIO: 2/564576

\_\_\_\_\_

VOL 12273 FOL 140 IS THE CURRENT CERTIFICATE OF TITLE

LAND

\_\_\_\_

LOT 2 IN DEPOSITED PLAN 564576

AT CABRAMATTA

LOCAL GOVERNMENT AREA FAIRFIELD

PARISH OF ST LUKE COUNTY OF CUMBERLAND

TITLE DIAGRAM DP564576

FIRST SCHEDULE

-----

THE COUNCIL OF THE MUNICIPALITY OF FAIRFIELD

SECOND SCHEDULE (2 NOTIFICATIONS)

\_\_\_\_\_\_

- 1 RESERVATIONS AND CONDITIONS IN THE CROWN GRANT(S)
- 2 DP564576 RIGHT OF WAY APPURTENANT TO THE LAND ABOVE DESCRIBED

NOTATIONS

\_\_\_\_\_

UNREGISTERED DEALINGS: NIL

\*\*\* END OF SEARCH \*\*\*

PRINTED ON 27/3/2015

<sup>\*</sup> Any entries preceded by an asterisk do not appear on the current edition of the Certificate of Title. Warning: the information appearing under notations has not been formally recorded in the Register.



64-64A-64B
BAREENAST
CAMLEY VALE

4

LAND AND PROPERTY INFORMATION NEW SOUTH WALES - TITLE SEARCH

FOLIO: 1/564576

-----

LAND

LOT 1 IN DEPOSITED PLAN 564576
AT CABRAMATTA
LOCAL GOVERNMENT AREA FAIRFIELD
PARISH OF ST LUKE COUNTY OF CUMBERLAND
TITLE DIAGRAM DP564576

FIRST SCHEDULE

THE COUNCIL OF THE MUNICIPALITY OF FAIRFIELD

SECOND SCHEDULE (3 NOTIFICATIONS)

-----

- 1 RESERVATIONS AND CONDITIONS IN THE CROWN GRANT(S)
- 2 DP564576 EASEMENT TO DRAIN WATER AFFECTING THE PART(S) SHOWN SO BURDENED IN THE TITLE DIAGRAM
- 3 DP564576 RIGHT OF WAY APPURTENANT TO THE LAND ABOVE DESCRIBED

NOTATIONS

UNREGISTERED DEALINGS: NIL

\*\*\* END OF SEARCH \*\*\*

lg:fair-lrao Greg Foster

PRINTED ON 21/5/2012





28 BEELAR OT CAMLEY HEIGHTS

LAND AND PROPERTY INFORMATION NEW SOUTH WALES - TITLE SEARCH

FOLIO: 2/584446

-----

VOL 13105 FOL 26 IS THE CURRENT CERTIFICATE OF TITLE

LAND

LOT 2 IN DEPOSITED PLAN 584446
AT CANLEY HEIGHTS
LOCAL GOVERNMENT AREA FAIRFIELD
PARISH OF ST LUKE COUNTY OF CUMBERLAND
TITLE DIAGRAM DP584446

FIRST SCHEDULE

THE COUNCIL OF THE MUNICIPALITY OF FAIRFIELD

SECOND SCHEDULE (2 NOTIFICATIONS)

1 RESERVATIONS AND CONDITIONS IN THE CROWN GRANT(S)

2 R463670 LEASE TO STEPHEN NATHAN SPINAK AND EDNA RYAN AS TENANTS IN COMMON. EXPIRES 31.12.2024

NOTATIONS

UNREGISTERED DEALINGS: NIL

\*\*\* END OF SEARCH \*\*\*

lg:fair-lrao Greg Foster

PRINTED ON 21/5/2012



Order number: 27723478 Your Reference: VH100.25861 27/03/15 11:50

## LAND AND PROPERTY INFORMATION NEW SOUTH WALES - TITLE SEARCH

FOLIO: 5/202980

\_\_\_\_\_

LAND

----

LOT 5 IN DEPOSITED PLAN 202980
AT CANLEY VALE
LOCAL GOVERNMENT AREA FAIRFIELD
PARISH OF ST LUKE COUNTY OF CUMBERLAND
TITLE DIAGRAM DP202980

FIRST SCHEDULE

\_\_\_\_\_

THE COUNCIL OF THE CITY OF FAIRFIELD

(DD I665486)

SECOND SCHEDULE (1 NOTIFICATION)

-----

1 RESERVATIONS AND CONDITIONS IN THE CROWN GRANT(S)

#### NOTATIONS

-----

NOTE: THE CERTIFICATE OF TITLE FOR THIS FOLIO OF THE REGISTER DOES NOT INCLUDE SECURITY FEATURES INCLUDED ON COMPUTERISED CERTIFICATES OF TITLE ISSUED FROM 4TH JANUARY, 2004. IT IS RECOMMENDED THAT STRINGENT PROCESSES ARE ADOPTED IN VERIFYING THE IDENTITY OF THE PERSON(S) CLAIMING A RIGHT TO DEAL WITH THE LAND COMPRISED IN THIS FOLIO.

UNREGISTERED DEALINGS: NIL

\*\*\* END OF SEARCH \*\*\*

PRINTED ON 27/3/2015

<sup>\*</sup> Any entries preceded by an asterisk do not appear on the current edition of the Certificate of Title. Warning: the information appearing under notations has not been formally recorded in the Register.



Page 1 of 1

25 CANLEY VALE RD

CANLEY VALE

LAND AND PROPERTY INFORMATION NEW SOUTH WALES - TITLE SEARCH

FOLIO: B/414988

-----

 SEARCH DATE
 TIME
 EDITION NO
 DATE

 9/7/2012
 2:16 PM
 2
 22/9/1993

LAND

LOT B IN DEPOSITED PLAN 414988
AT CANLEY VALE
LOCAL GOVERNMENT AREA FAIRFIELD
PARISH OF ST LUKE COUNTY OF CUMBERLAND
TITLE DIAGRAM DP414988

FIRST SCHEDULE

THE COUNCIL OF THE CITY OF FAIRFIELD

(DD I665486)

SECOND SCHEDULE (2 NOTIFICATIONS)

\_\_\_\_\_

- 1 RESERVATIONS AND CONDITIONS IN THE CROWN GRANT(S)
- 2 K200000P CAVEAT BY THE REGISTRAR GENERAL FORBIDDING
  UNAUTHORISED DEALINGS WITH PUBLIC RESERVES

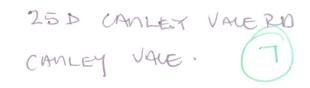
### NOTATIONS

NOTE: THE CERTIFICATE OF TITLE FOR THIS FOLIO OF THE REGISTER DOES
NOT INCLUDE SECURITY FEATURES INCLUDED ON COMPUTERISED
CERTIFICATES OF TITLE ISSUED FROM 4TH JANUARY, 2004. IT IS
RECOMMENDED THAT STRINGENT PROCESSES ARE ADOPTED IN VERIFYING THE
IDENTITY OF THE PERSON(S) CLAIMING A RIGHT TO DEAL WITH THE LAND
COMPRISED IN THIS FOLIO.
UNREGISTERED DEALINGS: NIL

\*\*\* END OF SEARCH \*\*\*

lg:fair-lrao Greg Foster

PRINTED ON 9/7/2012





LAND AND PROPERTY INFORMATION NEW SOUTH WALES - TITLE SEARCH

FOLIO: B/35534

\_\_\_\_\_

LAND

LOT B IN DEPOSITED PLAN 35534
AT CABRAMATTA
LOCAL GOVERNMENT AREA FAIRFIELD
PARISH OF ST LUKE COUNTY OF CUMBERLAND
TITLE DIAGRAM DP35534

FIRST SCHEDULE

FAIRFIELD CITY COUNCIL

(R AB596543)

SECOND SCHEDULE (1 NOTIFICATION)

1 THE LAND WITHIN DESCRIBED IS PUBLIC RESERVE

NOTATIONS

UNREGISTERED DEALINGS: NIL

\*\*\* END OF SEARCH \*\*\*

lg:fair-lrao Greg Foster

PRINTED ON 21/5/2012



LAND AND PROPERTY INFORMATION NEW SOUTH WALES - TITLE SEARCH

FOLIO: 263/227657

SEARCH DATE TIME

EDITION NO DATE

21/5/2012

4:06 PM

VOL 10278 FOL 45 IS THE CURRENT CERTIFICATE OF TITLE

LAND

LOT 263 IN DEPOSITED PLAN 227657

AT FAIRFIELD WEST

LOCAL GOVERNMENT AREA FAIRFIELD

PARISH OF ST LUKE COUNTY OF CUMBERLAND

TITLE DIAGRAM DP227657

FIRST SCHEDULE

THE COUNCIL OF THE MUNICIPALITY OF FAIRFIELD

(T L795415)

SECOND SCHEDULE (1 NOTIFICATION)

1 L795415 COVENANT

NOTATIONS

UNREGISTERED DEALINGS: NIL

\*\*\* END OF SEARCH \*\*\*

lg:fair-lrao Greg Foster

PRINTED ON 21/5/2012

Title Search Results Page 1 of 1

#### **Information Provided Through**

John McLaren & Co (NSW) Ph. 02 9231 4872 Fax. 02 9233 6557

InfoTrack Title Search An Approved LPI NSW Information Broker

LAND AND PROPERTY INFORMATION NEW SOUTH WALES - TITLE SEARCH \_\_\_\_\_\_

FOLIO: F/16606

SEARCH DATE TIME EDITION NO DATE 10:17 AM 29/1/2014

VOL 5400 FOL 241 IS THE CURRENT CERTIFICATE OF TITLE

LAND

LOT F IN DEPOSITED PLAN 16606 LOCAL GOVERNMENT AREA FAIRFIELD PARISH OF ST LUKE COUNTY OF CUMBERLAND TITLE DIAGRAM DP16606

FIRST SCHEDULE

THE COUNCIL OF THE CITY OF FAIRFIELD

(T Y578658)

SECOND SCHEDULE (1 NOTIFICATION)

-----

RESERVATIONS AND CONDITIONS IN THE CROWN GRANT(S)

NOTATIONS

UNREGISTERED DEALINGS: NIL


\*\*\* END OF SEARCH \*\*\*

VH100.25861

PRINTED ON 29/1/2014

<sup>\*</sup> Any entries preceded by an asterisk do not appear on the current edition of the Certificate of Title. Warning: the information appearing under notations has not been formally recorded in the Register. InfoTrack an approved NSW Information Broker hereby certifies that the information contained in this document has been provided electronically by the Registrar General in accordance with Section 96B(2) of the Real Property Act 1900.





LAND AND PROPERTY INFORMATION NEW SOUTH WALES - TITLE SEARCH

FOLIO: 1/43729

-----

LAND

LOT 1 IN DEPOSITED PLAN 43729
AT VILLAWOOD
LOCAL GOVERNMENT AREA FAIRFIELD
PARISH OF ST JOHN COUNTY OF CUMBERLAND
TITLE DIAGRAM DP43729

FIRST SCHEDULE

THE COUNCIL OF THE CITY OF FAIRFIELD

(T T160699)

SECOND SCHEDULE (2 NOTIFICATIONS)

\_\_\_\_\_

- 1 LAND EXCLUDES MINERALS AND IS SUBJECT TO RESERVATIONS AND CONDITIONS IN FAVOUR OF THE CROWN SEE MEMORANDUM S700000A
- 2 2664811 LEASE TO FAIRFIELD COMMUNITY RESOURCE CENTRE. EXPIRES 31-8-1997 OPTION OF RENEWAL 2 YEARS

#### NOTATIONS

NOTE: THE CERTIFICATE OF TITLE FOR THIS FOLIO OF THE REGISTER DOES NOT INCLUDE SECURITY FEATURES INCLUDED ON COMPUTERISED CERTIFICATES OF TITLE ISSUED FROM 4TH JANUARY, 2004. IT IS RECOMMENDED THAT STRINGENT PROCESSES ARE ADOPTED IN VERIFYING THE IDENTITY OF THE PERSON(S) CLAIMING A RIGHT TO DEAL WITH THE LAND COMPRISED IN THIS FOLIO.

UNREGISTERED DEALINGS: NIL

\*\*\* END OF SEARCH \*\*\*

lg:fair-lrao Greg Foster

PRINTED ON 21/5/2012



504 MARIBOROUGH UND FAIRFIELD HEIGHTS.

A division of the Department of Finance & Services

LAND AND PROPERTY INFORMATION NEW SOUTH WALES - TITLE SEARCH

FOLIO: 1/803139

-----

 SEARCH DATE
 TIME
 EDITION NO
 DATE

 21/5/2012
 4:12 PM
 1
 20/6/1990

LAND

LOT 1 IN DEPOSITED PLAN 803139
AT FAIRFIELD HEIGHTS
LOCAL GOVERNMENT AREA FAIRFIELD
PARISH OF ST LUKE COUNTY OF CUMBERLAND
TITLE DIAGRAM DP803139

FIRST SCHEDULE

THE COUNCIL OF THE CITY OF FAIRFIELD

SECOND SCHEDULE (1 NOTIFICATION)

1 RESERVATIONS AND CONDITIONS IN THE CROWN GRANT(S)

#### NOTATIONS

NOTE: THE CERTIFICATE OF TITLE FOR THIS FOLIO OF THE REGISTER DOES

NOT INCLUDE SECURITY FEATURES INCLUDED ON COMPUTERISED

CERTIFICATES OF TITLE ISSUED FROM 4TH JANUARY, 2004. IT IS

RECOMMENDED THAT STRINGENT PROCESSES ARE ADOPTED IN VERIFYING THE

IDENTITY OF THE PERSON(S) CLAIMING A RIGHT TO DEAL WITH THE LAND

COMPRISED IN THIS FOLIO.

UNREGISTERED DEALINGS: NIL

\*\*\* END OF SEARCH \*\*\*

lg:fair-lrao Greg Foster

PRINTED ON 21/5/2012



NELSON ST PAIRFIELD.

A division of the Department of Finance & Services

LAND AND PROPERTY INFORMATION NEW SOUTH WALES - TITLE SEARCH

FOLIO: 1/228772

----

VOL 10961 FOL 11 IS THE CURRENT CERTIFICATE OF TITLE

LAND

\_\_\_\_

LOT 1 IN DEPOSITED PLAN 228772

LOCAL GOVERNMENT AREA FAIRFIELD
PARISH OF ST LUKE COUNTY OF CUMBERLAND
TITLE DIAGRAM DP228772

FIRST SCHEDULE

THE COUNCIL OF THE MUNICIPALITY OF FAIRFIELD

SECOND SCHEDULE (1 NOTIFICATION)

1 LAND EXCLUDES MINERALS (S.536AA LOCAL GOVERNMENT ACT, 1919)

NOTATIONS

UNREGISTERED DEALINGS: NIL

\*\*\* END OF SEARCH \*\*\*

lg:fair-lrao Greg Foster

PRINTED ON 21/5/2012



NELGON ST PAIRFIEW.

A division of the Department of Finance & Services

LAND AND PROPERTY INFORMATION NEW SOUTH WALES - TITLE SEARCH

FOLIO: AUTO CONSOL 12878-138

SEARCH DATE

TIME

EDITION NO DATE

21/5/2012

4:16 PM

VOL 12878 FOL 138 IS THE CURRENT CERTIFICATE OF TITLE

LAND

LAND DESCRIBED IN SCHEDULE OF PARCELS AT FAIRFIELD LOCAL GOVERNMENT AREA FAIRFIELD PARISH OF ST LUKE COUNTY OF CUMBERLAND TITLE DIAGRAM DP249961

FIRST SCHEDULE

THE COUNCIL OF THE MUNICIPALITY OF FAIRFIELD

SECOND SCHEDULE (2 NOTIFICATIONS)

LAND EXCLUDES MINERALS AND IS SUBJECT TO RESERVATIONS AND CONDITIONS IN FAVOUR OF THE CROWN - SEE CROWN GRANT(S)

Z789635 LEASE TO PROSPECT COUNTY COUNCIL OF SUBSTATION NO.18744 TOGETHER WITH A PROPOSED CABLE WAY 3 WIDE SHOWN IN DP123905. EXPIRES 30.6.2016 OPTION OF RENEWAL 25 YEARS

NOTATIONS

UNREGISTERED DEALINGS: NIL

SCHEDULE OF PARCELS

LOTS 1-2 IN DP249961.


\*\*\* END OF SEARCH \*\*\*

lg:fair-lrao Greg Foster

PRINTED ON 21/5/2012







LAND AND PROPERTY INFORMATION NEW SOUTH WALES - TITLE SEARCH

FAILFIELD.

FOLIO: 1/583176

----

LAND

\_\_\_\_

LOT 1 IN DEPOSITED PLAN 583176
AT FAIRFIELD
LOCAL GOVERNMENT AREA FAIRFIELD
PARISH OF ST LUKE COUNTY OF CUMBERLAND
TITLE DIAGRAM DP583176

FIRST SCHEDULE

THE COUNCIL OF THE MUNICIPALITY OF FAIRFIELD

SECOND SCHEDULE (2 NOTIFICATIONS)

\_\_\_\_\_

- 1 RESERVATIONS AND CONDITIONS IN THE CROWN GRANT(S)
- 2 Z789635 LEASE TO PROSPECT COUNTY COUNCIL OF SUBSTATION PREMISES NO 18744, TOGETHER WITH A PROPOSED CABLEWAY 3 WIDE SHOWN IN DP123905. EXPIRES 30.6.2016 OPTION OF RENEWAL 25 YEARS

#### NOTATIONS

NOTE: THE CERTIFICATE OF TITLE FOR THIS FOLIO OF THE REGISTER DOES

NOT INCLUDE SECURITY FEATURES INCLUDED ON COMPUTERISED

CERTIFICATES OF TITLE ISSUED FROM 4TH JANUARY, 2004. IT IS

RECOMMENDED THAT STRINGENT PROCESSES ARE ADOPTED IN VERIFYING THE

IDENTITY OF THE PERSON(S) CLAIMING A RIGHT TO DEAL WITH THE LAND

COMPRISED IN THIS FOLIO.

UNREGISTERED DEALINGS: NIL

\*\*\* END OF SEARCH \*\*\*

lg:fair-lrao Greg Foster

PRINTED ON 21/5/2012



Order number: 27723478 Your Reference: VH100.25861 27/03/15 11:50

# LAND AND PROPERTY INFORMATION NEW SOUTH WALES - TITLE SEARCH

FOLIO: AUTO CONSOL 12878-138

\_\_\_\_\_

 SEARCH DATE
 TIME
 EDITION NO
 DATE

 27/3/2015
 11:50 AM

VOL 12878 FOL 138 IS THE CURRENT CERTIFICATE OF TITLE

LAND

\_\_\_\_

LAND DESCRIBED IN SCHEDULE OF PARCELS
AT FAIRFIELD
LOCAL GOVERNMENT AREA FAIRFIELD
PARISH OF ST LUKE COUNTY OF CUMBERLAND
TITLE DIAGRAM DP249961

FIRST SCHEDULE

THE COUNCIL OF THE MUNICIPALITY OF FAIRFIELD

SECOND SCHEDULE (2 NOTIFICATIONS)

\_\_\_\_\_\_

- 1 LAND EXCLUDES MINERALS AND IS SUBJECT TO RESERVATIONS AND CONDITIONS IN FAVOUR OF THE CROWN SEE CROWN GRANT(S)
- 2 Z789635 LEASE TO PROSPECT COUNTY COUNCIL OF SUBSTATION
  NO.18744 TOGETHER WITH A PROPOSED CABLE WAY 3 WIDE
  SHOWN IN DP123905. EXPIRES 30.6.2016 OPTION OF RENEWAL
  25 YEARS

NOTATIONS

\_\_\_\_\_

UNREGISTERED DEALINGS: NIL

SCHEDULE OF PARCELS

-----

LOTS 1-2 IN DP249961.

\*\*\* END OF SEARCH \*\*\*

#### PRINTED ON 27/3/2015

<sup>\*</sup> Any entries preceded by an asterisk do not appear on the current edition of the Certificate of Title. Warning: the information appearing under notations has not been formally recorded in the Register.



LAND AND PROPERTY INFORMATION NEW SOUTH WALES - TITLE SEARCH

FOLIO: C/348882

SEARCH DATE

TIME ----

EDITION NO DATE

21/5/2012

4:20 PM

\_\_\_\_

VOL 5500 FOL 29 IS THE CURRENT CERTIFICATE OF TITLE

LAND

LOT C IN DEPOSITED PLAN 348882 LOCAL GOVERNMENT AREA FAIRFIELD PARISH OF ST LUKE COUNTY OF CUMBERLAND TITLE DIAGRAM DP348882

FIRST SCHEDULE

THE COUNCIL OF THE MUNICIPALITY OF FAIRFIELD

(T R77390)

SECOND SCHEDULE (1 NOTIFICATION)

1 RESERVATIONS AND CONDITIONS IN THE CROWN GRANT(S)


NOTATIONS

UNREGISTERED DEALINGS: NIL

\*\*\* END OF SEARCH \*\*\*

lg:fair-lrao Greg Foster

PRINTED ON 21/5/2012





LAND AND PROPERTY INFORMATION NEW SOUTH WALES - TITLE SEARCH

FOLIO: 6/25299

\_\_\_\_

LAND

LOT 6 IN DEPOSITED PLAN 25299

LOCAL GOVERNMENT AREA FAIRFIELD

PARISH OF ST LUKE COUNTY OF CUMBERLAND

TITLE DIAGRAM DP25299

FIRST SCHEDULE

FAIRFIELD CITY COUNCIL

(R AF966078)

SECOND SCHEDULE (O NOTIFICATIONS)

\_\_\_\_\_

NIL

NOTATIONS

UNREGISTERED DEALINGS: NIL

\*\*\* END OF SEARCH \*\*\*

lg:fair-lrao Greg Foster

PRINTED ON 21/5/2012

Title Search Results Page 1 of 1

#### **Information Provided Through**

John McLaren & Co (NSW) Ph. 02 9231 4872 Fax. 02 9233 6557

# **Title Search**

InfoTrack
An Approved LPI NSW
Information Broker

LAND AND PROPERTY INFORMATION NEW SOUTH WALES - TITLE SEARCH

FOLIO: 1/951311

-----

VOL 2825 FOL 83 IS THE CURRENT CERTIFICATE OF TITLE

LAND

----

LOT 1 IN DEPOSITED PLAN 951311

LOCAL GOVERNMENT AREA FAIRFIELD

PARISH OF ST LUKE COUNTY OF CUMBERLAND

TITLE DIAGRAM DP951311

FIRST SCHEDULE

\_\_\_\_\_

THE COUNCIL OF THE MUNICIPALITY OF SMITHFIELD AND FAIRFIELD

SECOND SCHEDULE (1 NOTIFICATION)

\_\_\_\_\_

\* 1 A196312 LAND EXCLUDES MINERALS (SEC. 141 PUBLIC WORKS ACT, 1912)

NOTATIONS

-----

UNREGISTERED DEALINGS: NIL

\*\*\* END OF SEARCH \*\*\*

VH100.25861

PRINTED ON 29/1/2014

<sup>\*</sup> Any entries preceded by an asterisk do not appear on the current edition of the Certificate of Title. Warning: the information appearing under notations has not been formally recorded in the Register. InfoTrack an approved NSW Information Broker hereby certifies that the information contained in this document has been provided electronically by the Registrar General in accordance with Section 96B(2) of the Real Property Act 1900.